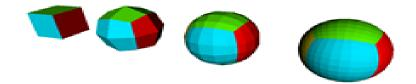
Interpolating climate data using UV-CDAT



Alex Pletzer, Dave Kindig, and Srinath Vadlamani (Tech-X Corp.) – LibCF/GRIDSPEC

Paul Durack, Charles Doutriaux, Jeff Painter, and Dean Williams (LLNL) – UV-DAT, CMIP5

Ryan O'Kuinghttons, Bob Oehmke (NOAA) -

ESMF

pletzer@txcorp.com

Jan 23 2012, AMS, New Orleans Work funded by MoDAVE: DOE/SBIR DE-FG02-08ER85153



UV-CDAT is the substrate upon which a software ecosystem can be built

- UV-CDAT builds many packages including scipy, ipython, Pmw, PyQt, Extending UV-CDAT can be as simple as typing "python setup.py install"
 - **Examples:**
 - mpi4py (Message Passing Interface for Python)
 - petsc4py (sparse matrix solvers, non-linear equations, time steppers, ...) [Lisandro Dalcin]
 - PyGNL
 - PyLog (PROLOG engine)
 - nltk (Natural Language Toolkit)
 - Wavelets, database, web services, symbolic math,



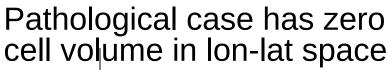
Currently available options for regridding in Python/UV-CDAT

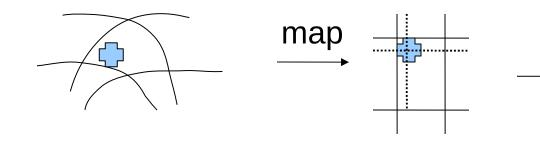
- regrid2 (in CDAT 5.2)
 - 2D, horizontal grid is a cross product of axes
- SCRIP (in CDAT 5.2)
 - 2D, curvilinear grids, conservative/linear/spline. Lacks documentation (was not able to use)
- LibCF
 - Multi-dimensional but only linear (in UV-CDAT 6.0). Interface to C library using ctypes.
- ESMF/ESMP
 - 2D/3D, option between linear, conservative, Python interface recently made available by Ryan O'Kuinghttons. Interface to C ESMF (ESMC) via ctypes.

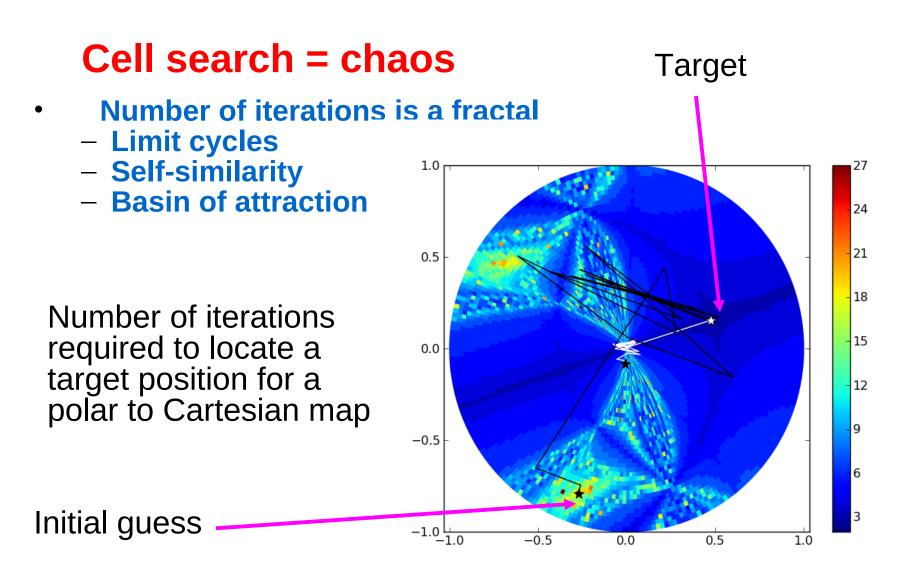


LibCF regridding/interpolation

- Linear interpolation using nearest neighbors only
 - No over-shooting
 - Straightforward to parallelize
- **Pseudo-Newton search of position in index space**
 - Only one iteration required for uniform, rectilinear grids
- Line search to improve convergence
- Use previous index location as initial guess when regridding from structured to structured grids
- Handles dateline, can be anywhere
- Pole remains a problem
- Has support for masking





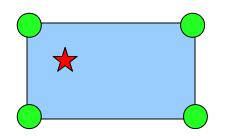




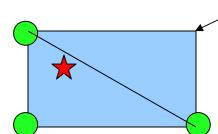
How LibCF deals with masking

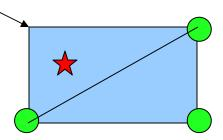
- Will do its best to interpolate in the presence of masked (or invalid) values
- 3 cases:
 - All values in a cell are valid
 - Some invalid values
 - Switch from quadrilateral/hexahedron to triangle/tetrahedron interpolation

Invalid node



All nodal values are valid





One missing value interpolation is still possible

Not possible to interpolate

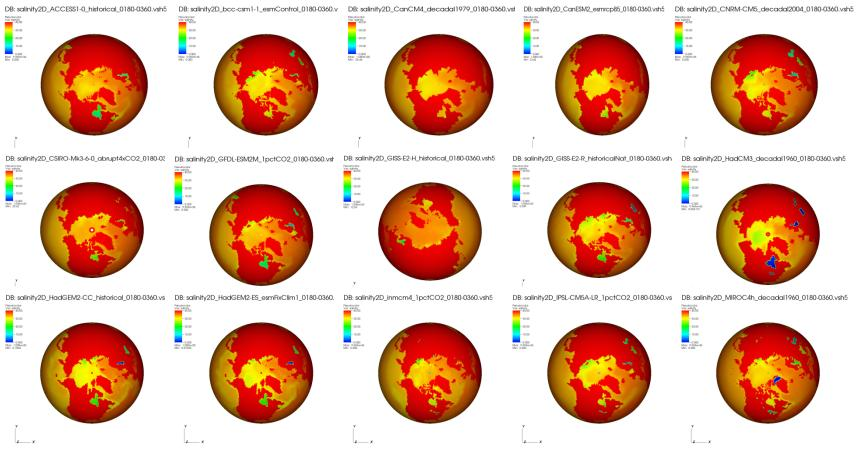


How to call LibCF regrid from UV-CDAT

```
from cdms2 import gsRegrid
# .... src_y, src_x can be curvilinear coordinates
# or axes, ditto for dst_y, dst_x, ....
# takes numpy or cdat cdms^2 type variables
src_grd = [..., src_y, src_x]
dst_grd = [..., dst_y, dst_x]
# constructor
rg = gsRegrid.Regrid(src_grd, dst_grid,
                       mkCyčlić = Faľse,
                       handleCut = False,
                       src bounds = None)
# compute interpolation weights
rg.computeWeights(nitermax=20, tolpos=0.01)
# interpolate src_field, result is dst_field
rg(src_var, dst_var)
```



LibCF: 2D interpolation was tested on 23 ocean models

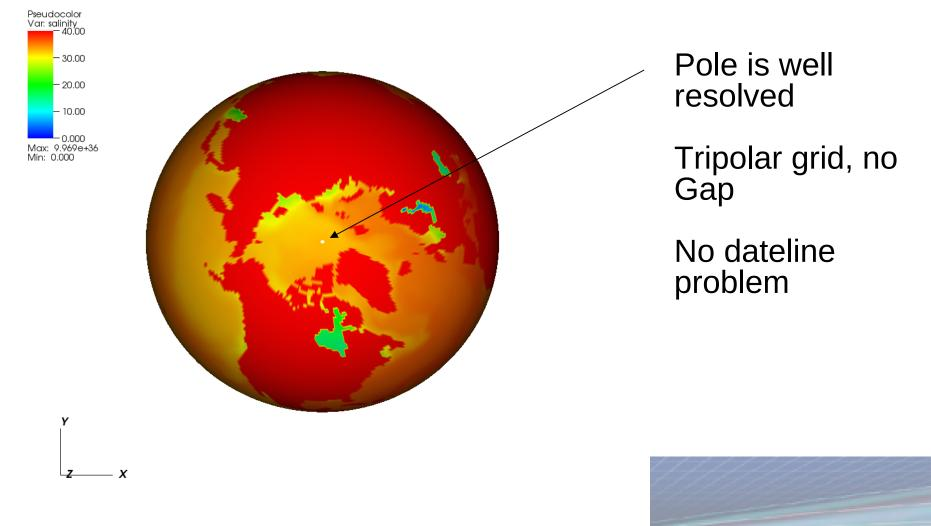


... etc.



LibCF: GFDL model was made cyclic and additional row was added to fill in gap

DB: salinity2D_GFDL-ESM2M_1pctCO2_0180-0360.vsh5



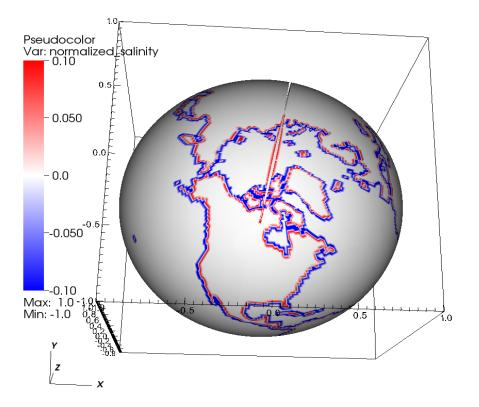
LibCF: interpolation of CNRM model shows small gap

DB: salinity2D_CNRM-CM5_decadal2004_0180-0360.vsh5

Pseudocolor Var: salinity 40.00 Pole less well - 30.00 resolved - 20.00 - 10.00 0.000 Small gap Max: 9.969e+36 Min: 0.000 Y х

Interpolation error after interpolating back onto the source grid

• Error is mostly near the coast line

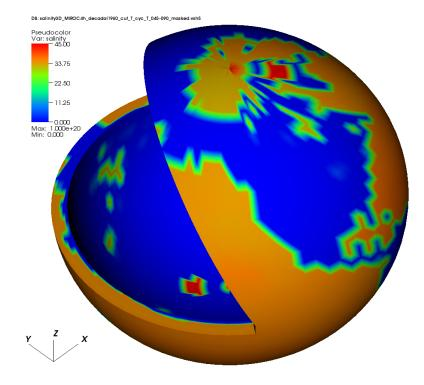


ТЕСН

user: pletzer Wed Jan 18 08:46:12 2012

LibCF: 3D test cases

- Takes ~ 20-60 seconds (only 10 levels)
- MIROC hi-res model





Can be easily parallelized using (e.g.) mpi4py

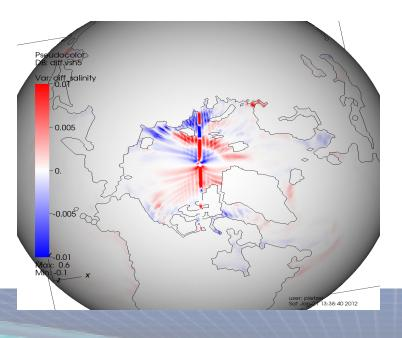
- Embarrassingly parallel, use for instance a decomposition in longitudes
- Example of speedup on a 8-core workstation (3D)
- Load balancing is the limit





How does ESMF/ESMP regridding compare to LibCF?

- Full interface (multi-linear, conservative, and patch) available in Fortran 90 and C. First order and higher order supported for nodal, conservative and patch interpolation.
- Python interface currently restricted to multi-linear interpolation and 8-byte floats (likely a temporary limitation)
- Distinguishes between topological (parametric) and space dimensions. This allows ESMF regridding to overcome the problem at the pole.



Difference between LibCF and ESMF Interp. ~ 1% or less



Summary

- Highly distorted lat-lon grids present challenges for interpolation software
 - Cuts
 - Jump in longitude
 - Pole
- LibCF interpolation has benefited from being exposed to "real" datasets
- Timings: gsRegrid takes ~ few seconds for 2D, ~40 seconds for 3D
- Can apply domain decomposition and MPI parallelization to accelerate weight computation (embarrassingly parallel)
- Lack of conservation ~ 2%. Can be "fixed" globally by multiplying weights by a constant factor



Summary (2)

- ESMF interpolation likely to offer best solution when conservation is required
 - Actively working with ESMF developers to extend Python API
 - Work by Peggy Li [ESMF Offline Regrid Generator Performance Comparison with SCRIP] shows good scalability and accuracy for atmospheric model

